



NEIL DAILEY, SIOR Executive Vice President 918.853.7337 ndailey@mcgrawcp.com KALVIN BURGHOFF Vice President 832.689.7095

kburghoff@mcgrawcp.com

DAKOTA BRASHER Sales Associate 918.948.5778 dbrasher@mcgrawcp.com 12939 East 116th St North, Owasso, OK 74021

12939 East 116th Street North, Owasso, OK 74021

Property Summary



PROPERTY DESCRIPTION

Newer construction, well-maintained facility with single-owner history. Strategically located site near the corner of N 129th E Ave & E 116th St N near Highway 169, ensuring excellent traffic flow and exposure. The area is surrounded by a mix of commercial, residential, and retail establishments such as Walmart, Dutch Bro's Coffee, ACE Hardware, etc., providing a built-in customer base for potential businesses.

Building & Site:

+/- 3,692 SF on +/- 0.94 Acres

Zoning: CS (Commercial Shopping, with US-169 Overlay)

Flood Zone: Zone X (Area of Minimal Hazard)

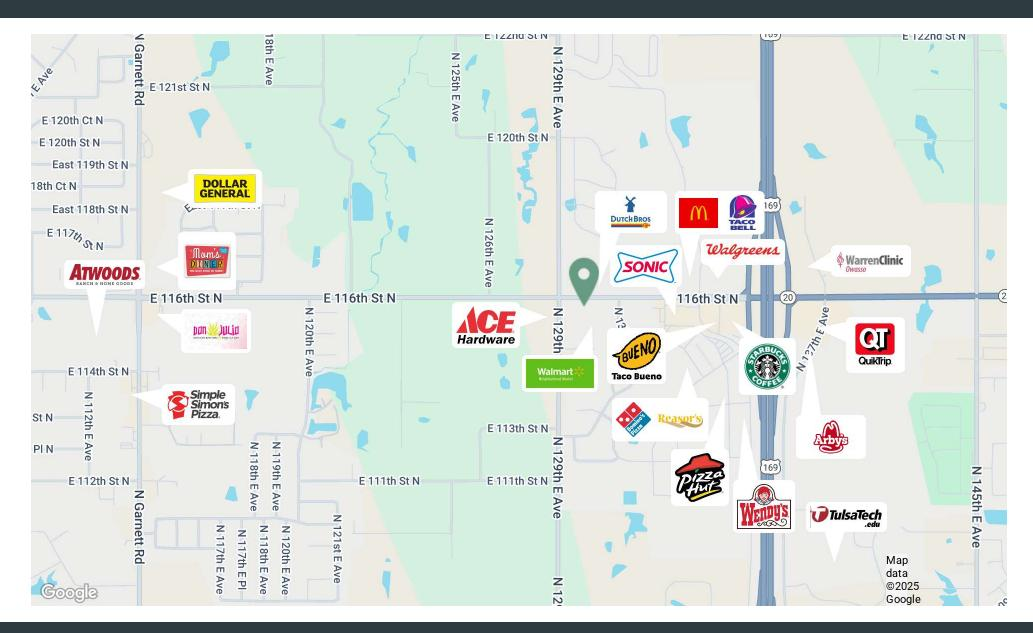
OFFERING SUMMARY	
Sale Price:	\$2,600,000
Lot Size:	0.94 Acres
Building Size:	3,692 SF

Buildout:

- 6 Ops with water
- 1 Hazard Waste room
- 1 Radiation room
- Central Nurse Hub
- 1 Data room



12939 East 116th Street North, Owasso, OK 74021









12939 East 116th Street North, Owasso, OK 74021

Additional Photos









12939 East 116th Street North, Owasso, OK 74021





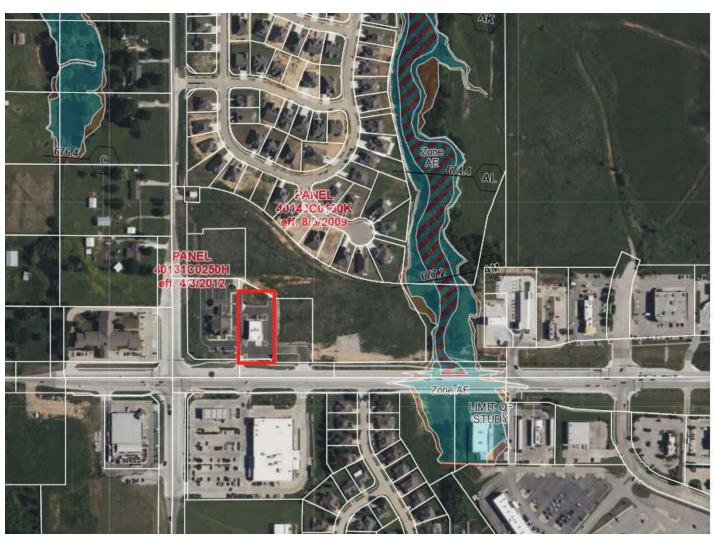
12939 East 116th Street North, Owasso, OK 74021

Zoning Map





12939 East 116th Street North, Owasso, OK 74021



FEMA - NFHL (National Flood Hazard Layer) FIRM Panels Cross-Sections Flood Hazard Boundaries — Limit Lines NP SFHA / Flood Zone Boundary Flowage Easement Boundary Flood Hazard Zones 1% Annual Chance Flood Hazard Regulatory Floodway Special Floodway Area of Undetermined Flood Hazard 0.2% Annual Chance Flood Hazard Future Conditions 1% Annual Chance Flood Hazard Area with Reduced Risk Due to Levee

Area with Risk Due to Levee

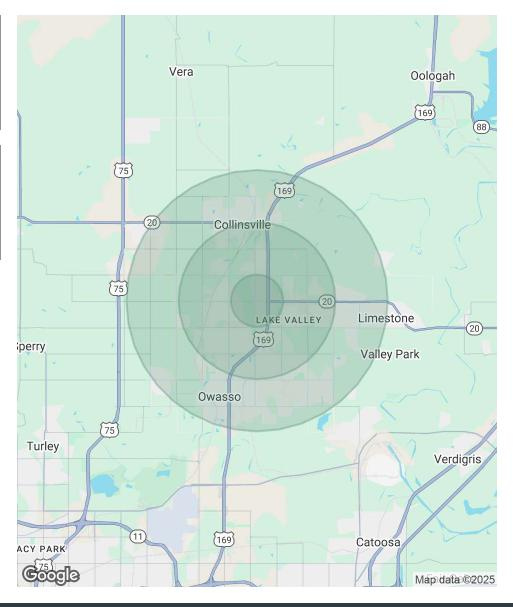
12939 East 116th Street North, Owasso, OK 74021

Demographics Map & Report

POPULATION	1 MILE	3 MILES	5 MILES
Total Population	3,060	34,902	68,694
Average Age	37	38	39
Average Age (Male)	35	37	37
Average Age (Female)	39	39	40

HOUSEHOLDS & INCOME	1 MILE	3 MILES	5 MILES
Total Households	1,171	12,613	25,345
# of Persons per HH	2.6	2.8	2.7
Average HH Income	\$93,970	\$103,401	\$107,806
Average House Value	\$269,777	\$267,220	\$287,677


Demographics data derived from AlphaMap





12939 East 116th Street North,

Owasso, OK 74021



NEIL DAILEY, SIOR

Executive Vice President

Cell: 918.853.7337 ndailey@mcgrawcp.com



KALVIN BURGHOFF

Vice President

Cell: 832.689.7095 kburghoff@mcgrawcp.com



DAKOTA BRASHER

Sales Associate

Cell: 918.948.5778 dbrasher@mcgrawcp.com